



Table 1 – Number of Pro	perties Consulted and	Responses Received
	perties consulted and	Responses Received

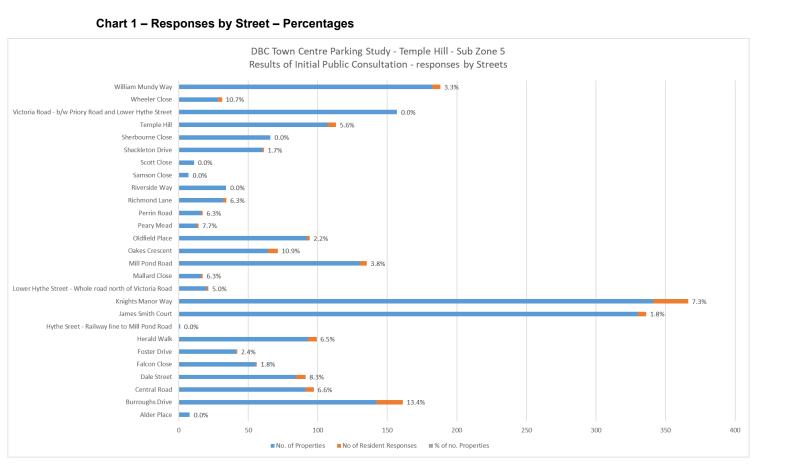
	T	
Total properties	2217	100%
Total no of responses	119	5.4%
Hardcopy Responses	0	0.0%
Online Responses	119	100.0%
Total	119	0.0%
Total Residents	118	99.2%
Total Businesses	1	0.8%
Resident or Business	0	0
Hardcopy and Online Total	119	100.0%
Note - Business respondent didn't provide address.		

#### Table 2 – Number of Properties Consulted and Responses Received – Public Highway Only

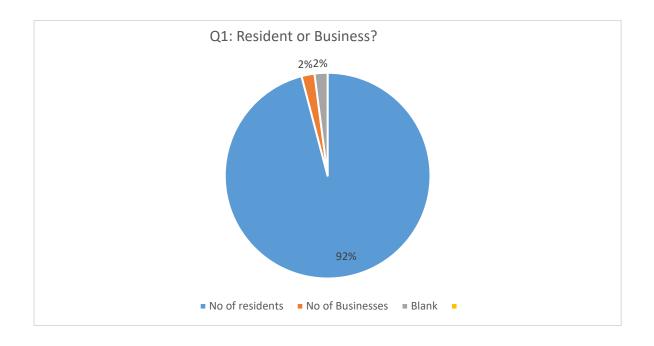
Road Name	No. of properties consulted	No. of responses	% of No. of properties
Central Road	88	6	6.8
Falcon Close	55	1	1.8
Herald Walk	93	6	6.5
Hythe Street – Railway line to Mill Pond Road	1	0	0.0
Knights Manor Way	341	25	7.3
Lower Hythe Street – Whole road north of Victoria Road	20	1	5.0
Mallard Close	16	1	6.3
Mill Pond Road	130	5	3.8
Riverside Way	34	0	0.0
Temple Hill	107	6	5.6
Victoria Road between Priory Road and Lower Hythe Street	157	0	0.0

C:\Users\local\_Imay\INetCache\Content.Outlook\JY60OK9C\20241009 SZ5 Summary responses.docx

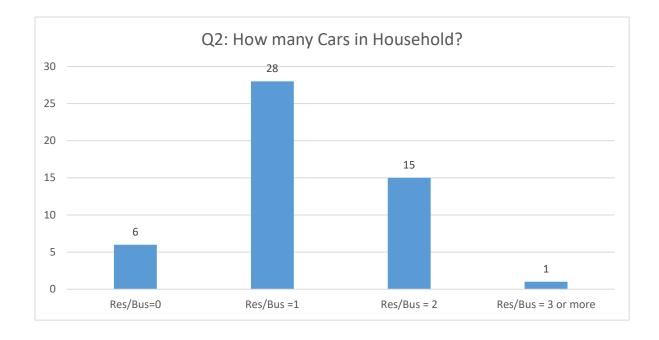


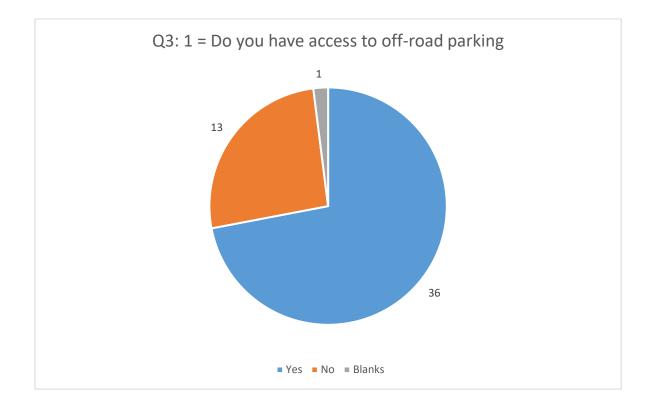


#### Below are breakdown of the responses to Survey Questionnaire: Q1 to Q16

















#### Dartford Town Centre Parking BOROUGH COU Sub Zone 5: Temple Hill Ward area: Summary of Informal Consultation Results Consultation Date – 15 January to 25 February 2024

